





Our city emblem has been designed using the first Japanese hiragana character in the name of Yokote City (\updownarrow), the first Japanese hiragana character in the name of Hiraka District (\mho) and the first letter in English from Yokote City (Y). The colors represent the harvest, rural areas and clear streams. This creates an image of a rural city that has abundant nature, heart and dreams with towns of refreshing and lively people.

In spring, the flowers bloom all at once with the thawing of the snow; in the hot summer, the abundant sunlight raises the crops; in autumn, the mountains quickly become seeped in a brocade of colors; and in winter, the heavy snow covers all. Yokote City in Akita Prefecture is an area full of color throughout the year with cherry blossom festivals in spring, passionate festivals in summer, harvests in autumn and serenity in winter.

This Yokote City is a city with many kind and gentle residents and strong relationships between people. This is maybe because Yokote City is where massive amounts of rice have been harvested since long ago. We are also blessed with a wonderful environment in which our children can learn and have fun with a carefree spirit.

This Yokote City has a life overflowing with the power of people that cannot be seen in numbers and data. Please make sure to visit our Yokote City at least once. We are sure Yokote City will also become your hometown too.

By Region	(March 31,	(Unit: People				
Region	Population	Male	Female	No. of Household		
Yokote	36,429	17,190	19,239	14,743		
Masuda	7,219	3,442	3,777	2,559		
Hiraka	12,827	6,073	6,754	4,162		
Omonogawa	9,509	4,512	4,997	3,152		
Omori	6,352	2,967	3,385	2,277		
Jumonji	13,008	6,179	6,829	4,662		
Sannai	3,507	1,656	1,851	1,237		
Taiyu	4,965	2,379	2,586	1,602		
Total	93,816	44,398	49,418	34,394		
Age Composition (March 31, 2016)						
Category Population Component Ratio						
Youth population (0 to 14) 9,919 10.57%						
Working-ag	e population	(15 to 64)	51,156	54.53%		
Old age population (65 and Over) 32,741 34.90%						
Population (Changes (Octol	per 2014 to Sep	ptember 2015)			
Natural ch	nanges: -889 pe	ople (519 birtl	ns and 1,408 do	aths)		
Social changes: -559 people (1,678 people moved in and 2,237 people moved out) No. of registered foreigners: 335 (December 31, 2015)						

the No. 2 Yokote City Comprehensive Plan as our basic guideline for government administration. We are now working on building a sustainable city in response to the severe socio-economic environment. Together with this, we are striving to build an attractive city.

Key Goalsof town planning

Be a city with plenty of places to work and where to be born/raised

opportunities and promoting sports.

Build a city where the beautiful nature and rich lifestyles are handed down to future generations

We will build a city that protects the rich natural environment and lets people live with peace of mind.

Build a city of industry with vitality taking advantage of local resources We will aim to promote industry that brings in people and creates jobs by taking advantage of our attractive local resources.

Build a city where it is possible to live easily in comfort with peace of mind We will build a convenient and comfortable city by strengthening the urban infrastructure that supports people's lives.

Build a city where everyone can shine through the wisdom that evervone possesses

We will build a city where our kind and always smiling residents play the leading role.

For plan implementation


We will promote creative government administration to realize the feelings of our citizens while thinking about Yokote.

NOKOTE CITY OUTLINE YOKOTE CITY OUTLINE

Treasure Trove of Agriculture and

Abundant harvests fostered by the fertile land

The abundant harvests of Yokote are produced by being nurtured in a climate with fertile soil and a large difference between the heat/cold. Yokote City is one the leading grain-producing regions in Akita Prefecture. However, in addition to rice, we boast many safe and delicious agricultural products here. These include apples, grapes, cherries, watermelons and shiitake mushrooms. Many people visit Yokote and crowd our streets here in search of the Yokote yakisoba (fried noodles) that won the Gold Grand Prix at the B-1 Grand Prix festival for local cuisine.











- 1) Apple Plantation in Harvest Seas
- 2) Rice
- Osawa Grapes
 Jumonji Cherries
- 5) Eggplant Sushi Rolls




Yokote Yakisoba (Fried Noodles)

This is local cuisine that has been loved for many years in Yokote. This dish is made with boiled noodles made in Yokote with minced pork and cabbage serving as the ingredients. Yokote yakisoba is characterized by the fact it is cooked in sauce containing stock in each restaurant and then served with fried egg and vegetables pickled in soy sauce. There are about 50 Yokote Yakisoba Noren-kai affiliated restaurants in the city.




Hoshimochi (Dried Rice Cake)


Osawa Grape Juice





Tomatoes (Rinka 409 and Rosso Neapolitan)





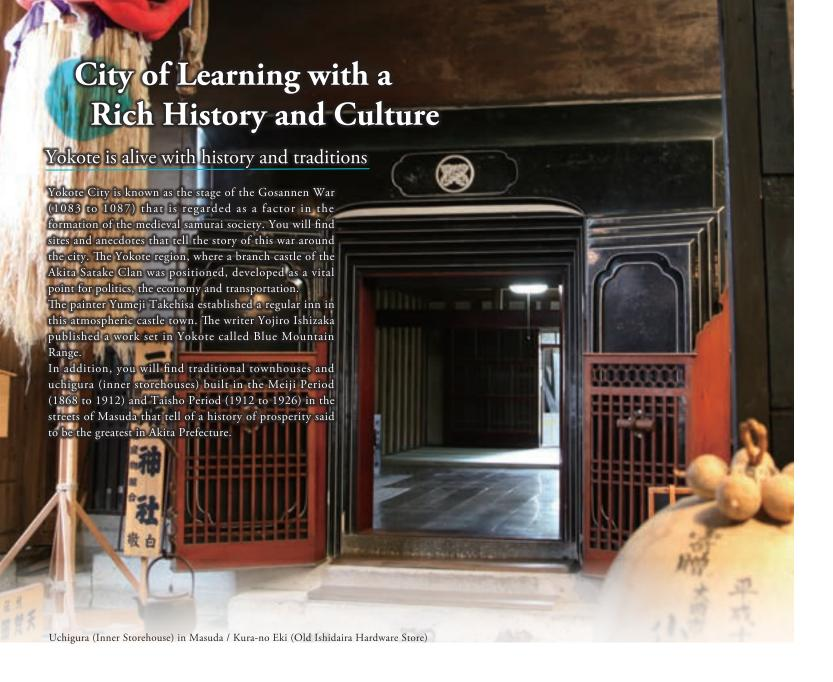








Pickles






From the First Volume Ganko-no Midare (Disturbance of the Flying Geese) in a Picture Scroll Depicting the Gosannen Wat







Old Nisshinkan Building (Prefectural Listed Tangible Cultural Property)



Yojiro Ishizaka Literature Memorial Museum













Yokote: Sports City

Yokote was declared to be a sports city in Yokote Gymnasium on April 20, 2013 with the participation of about 1,000 sports officials and citizens. The declaration was made that all citizens would come together to promote sports with healthy urban planning and local revitalization. The purpose of this declaration is for all citizens to encounter sports that they will love their whole lives and to live healthily. We are aiming to be a city where everyone - from children to adults - can feel the wonderfulness of being involved in sports.

- Challenge Day with the Participation of All Citizens
- 2) Cycling
- 3) Yokote Wakasugi Cup
- 4) Sports YUKIYOSE World Championships
- 5) Walking Day
 6) Kenko-no Eki (Health Station)

Sights in Yokote to See and Enjoy

Yokote is a city with fun seasonal festival

Yokote City has a wealth of seasonal events, traditions and tourist attractions. Our regional treasures come with recommendations from our proud residents and have won a reputation as being worth visiting from tourists here. Please make sure to get in touch with the charms of Yokote.

Number of Tourists (F	Y2015)			(Unit	: Thousands of peo
Event/Festival	No. of Tourists	FY2015 Dates	Event/Festival	No. of Tourists	FY2015 Date
Kamakura	470	2/14~2/16	Taiyu Summer Festival	10	7/29
Bonden (Braham-Deva)	43	2/16~2/17	Ha Ha Ha Festival	8	8/8
Cherry Blossom Festival	70	4/18~5/6	Okuri Bon Festival	115	8/15~16
Mato Park Cherry Blossom Festiv	al 36	4/25~5/6	Masuda Fireworks	48	9/14
Omori Resort Village Phlox Festi	val 36	5/19~5/27	Asamai Hachiman Shrine Festiv	al 14	9/15~9/16
Iris Festival	53	6/30~7/8	Taro Cormel Festival in Tsuruga	ike 39	9/16
Cherry Festival	8	6/20~7/15	Chrysanthemum Festiva	1 25	10/27~11/





















6) Moss Phlox in Omori Resort Village

7) Yokote Sparkler Event 8) Okuri Bon Festival in Yokote 9) Iris Flowers in Asamai Park

10) Wash Tub Rowing Competition



Urban Development Resistant to Disasters

Yokote is aiming to be a city where people can live with peace of mind

Yokote City was also affected by the Great East Japan Earthquake that struck on March 11, 2011. Tremors with a seismic intensity of 5-lower were observed here and there were power outages. We are now aiming to be a city where people can live with peace of mind. For example, we have formulated the Yokote City Regional Disaster Prevention plan using this earthquake as a lesson to ensure the means to convey information in an emergency, secure evacuation sites and develop a flood hazard map.

No. of traffic accidents: 189 No. of emergency dispatches: 3,617 No. of fires: 49



Yokote City Disaster Prevention Radio These are radios with a disaster prevention

administration function to automatically switch on in the event of an emergency and broadcast disaster information from the city using the radio waves of Yokote Kamakura FM.







2) Yokote City Firefighting Headquarters / Fire Station

3) Disaster Prevention Practice with Citizens



Aiming to Be a Lively and Vibrant City Supporting Rich Lifestyles

Yokote will become a city where everyone can work

Yokote City is a leading area for automobile-related companies in the prefecture. We are working on the promotion of industry by taking advantage of these. In addition, we provide various support and incentive systems to welcome everyone in these companies. As an example, we are drawing on the strengths of companies to build a vibrant city by backing up the manufacturing of firms and by providing generous support to IT-related enterprises. Furthermore, we are also focusing our efforts on promoting commerce. We are achieving this by supporting efforts that assist shopping districts and stimulate economic activities in the community.



Creating Environments to Learn

Yokote will become a city that raises people who will open up the future

The academic achievements of Yokote City are in the top class across Japan. We are striving to develop people who will open up the future with love and pride for their hometown of Yokote City toward the realization of high aspirations and dreams by each and every individual - from children to adults.

Categor	y No. of School:	No. of Children/Studen
Elementary schools	19	4,214
Junior high sc	hools 8	2,393
High schoo	ls 6	2,912
Kindergarte	ens 4	214











- 5) Making Experience (Kneading Experience) 3) Library English Speaking Meeting (Alphabet Soup)

Statistics of **Yokote City**

Location and City Conditions

Yokote City is located inland in the southern part of Akita Prefecture. Eight villages, towns and cities (Yokote City, Masuda Town, Hiraka Town, Omonogawa Town, Omori Town, Jumonji Town, Sannai Village and Taiyu Village) merged on October 1, 2005 to create the second largest city in Akita Prefecture with a population of

The east is located in the Ou Mountains while the west is located in the center of Yokote Basin surrounded by the Dewa Hills. The city stretches out 45.4km east to west and 35.2km north to south. Omono River (which is joined by Naruse River that starts in the Ou Mountains and Kaize River) and Yokote River run through the region. This has led to fertile rice fields being formed in the central part of the region.

Longitude: North latitude 39 degrees 18 minutes Latitude: East longitude 140 degrees 33 minutes

Total area


(Source: 2008 National Area Survey by Municipality/Prefecture (GSI Technical Document: E2-No. 61))

East to west: 45.4km North to south: 35.2km

Temperature

			•						Sou	rce: Japan	Meteorol	logical Ag	ency Mon	thly Repor
Ca	itegory	Jan	Feb	Mar	Apr	May	Jun	Jul	Aug	Sep	Oct	Nov	Dec	Annual Average
	Average	$\triangle 2.0$	△1.7	3.7	10.8	15.3	19.6	24.0	23.7	20.3	14.2	6.9	2.7	11.4
2008	Highest	0.2	1.3	8.4	17.0	21.5	25.0	28.6	28.7	26.2	19.3	11.8	6.6	16.2
1.4	Lowest	$\triangle 4.6$	$\triangle 4.7$	$\triangle 0.3$	4.9	10.1	14.7	20.2	19.9	15.4	9.9	3.0	$\triangle 0.7$	7.3
	Average	△0.6	△1.2	1.9	7.5	14.6	21.0	24.7	27.2	21.2	14.5	7.6	2.5	11.7
2010	Highest	1.9	2.5	5.7	12.9	20.0	26.5	29.6	32.3	25.9	19.9	12.3	5.9	16.3
	Lowest	$\triangle 3.3$	$\triangle 4.7$	$\triangle 1.5$	3.1	9.8	16.3	21.2	23.2	17.4	10.3	3.3	$\triangle 0.4$	7.9
	Average	△2.9	△2.9	1.8	8.5	15.0	19.6	23.6	26.7	23.9	14.2	6.8	△0.2	11.2
2012	Highest	$\triangle 0.5$	0.2	5.4	14.5	20.1	25.5	28.4	32.4	29.3	19.4	10.6	2.5	15.7
64	Lowest	△5.9	$\triangle 6.2$	△1.7	3.4	10.7	14.8	19.5	21.9	19.6	9.7	3.5	$\triangle 2.9$	7.2
	Average	△1.8	△1.5	2.0	8.1	15.5	21.5	24.1	24.2	19.0	12.7	7.6	△0.1	10.9
2014	Highest	0.9	1.4	5.8	15.1	22.0	27.1	29.5	28.5	25.1	18.6	12.6	2.2	15.7
	Lowest	△4.7	$\triangle 4.6$	△1.4	2.2	10.2	17.3	19.8	21.2	14.6	8.0	3.4	△2.8	6.9

Temperature in 2014



Total	95,869,800,000yen
Ordinary accounting	50,671,600,000yen
Corporate accounting	28,593,400,000yen
Special accounting (Excluding the amount for normal accounting)	16,604,800,000yen

for normal accounting)	10,00 1,000,000 , 011			
ancial Affairs Situation (FY2014 Ordinary Accounting)				
Financial capability index (three-year a	verage) 0.33			
Debt expenditure ratio	9.0%			
Current account balance ratio	88.9%			
Bond issuance limit ratio	7.0%			
Real debt service ratio	9.7%			
Amount on hand in reserves	16,280,814,000yen			
Amount of hand in municipal bonds	65,621,900,000yen			
Amount of hand in municipal bonds (total accounting)	108,631,000,000yen			

ome and Expenditure Situation	(FY2014 Ordinary Accounting
Total revenues	57,431,813,000yen
Total expenditures	55,496,348,000yen

Land (Acreage) 67,540,263m² Buildings (Total floor area) 615,892m²

Access to Yokote City

Sapporo

Osaka/ Nagoya

Tokyo

	Railroad	
	es do not include any waiting ries depending on the num	
Se	ction	Time Require
Akita - Yokote	JR Ou Main Line	Approx. 1 hou and 10 minute
Morioka - Omagari - Yokote	Akita Shinkansen / JR Ou Main Line	Approx. 1 hou and 30 minute
Sendai - Omagari - Yokote	Akita Shinkansen / JR Ou Main Line	Approx. 2 hou and 50 minute
Tokyo - Omagari - Yokote	Akita Shinkansen / JR Ou Main Line	Approx. 3 hou and 30 minute
Sendai - Kitakami - Yokote	Tohoku Shinkansen / JR Kitakami Line	Approx. 2 hou and 10 minute
Tokyo - Kitakami - Yokote	Tohoku Shinkansen / JR Kitakami Line	Approx. 4 hou
Yamagata - Shinjo - Yokote	Yamagata Shinkansen / JR Ou Main Line	Approx. 3 hou
Tokyo - Shinjo - Yokote	Yamagata Shinkansen / JR Ou Main Line	Approx. 5 hou

- Yuzawa Jumonji Yokote Sendai Omagari Rokugo Yokote Sendai
- Highway Bus (For Akita)

Population

Census: Preliminary Figures (October 1, 2015) *Exact figures are scheduled to be announced in October 2016

Population No. of Households

31,493

92,214 43,262 men

kita Akita Shink

To Tokyo

Akita - Yokote

Sendai - Yokote

Tokyo - Yokote

Akita Airport

Tokvo: Haneda - Akita Nagoya: Chubu - Akita

Osaka: Itami - Akita

■ Airport shuttle bus

Airport shuttle bus

Rental car (Approx. 1 hour)

Car

Sapporo: New Chitose - Akita Approx. 1 hour and 10 minutes

(Approx. 40 minutes to the West Exit of Akita Station and approx. 1 hour from JR Akita Station to JR Yokote Station)

☐ Means of Connecting from Narita Airport to Haneda

(Approx. 1 hour and 20 minutes to Terminal 2 of Haneda Airport)

☐ Means of Connecting from Akita Airport Airport Liner (Shared taxi) (Approx. 1 hour and 20 minutes to Yokote)

Time Required

Approx. 1 hour Approx. 50 minutes

Time Required Approx. 1 hour and 10 minutes

Approx. 1 hour and 30 minutes

Approx. 1 hour and 40 minutes

Approx. 2 hours and 10 minutes

Approx. 5 hours and 30 minutes

Calculated based on 100km/h on the Tohoku Expre and 80km/h on the Akita Expressway

48,952 women



Population Changes			
Year	Population		
1970	124,160		
1975	119,716		
1980	120,479		
1985	119,088		
1990	115,761		
1995	112,600		
2000	109,004		
2005	103,652		
2010	98,367		
2015*	92,214		
Droliminary Gaussa	ivon for 2015		

*Preliminary figures given for 2015

Population Changes Graph 125,000 120,000 115,000 110,000 105,000 100,000 95,000 90,000 85,000 80,000

Living

Home ownership rate No. of people per household Water supply penetration rate Water flushing rate (public and agriculture) Garbage collection rate

84.5% (Oct 1, 2010) 3.02 81.5% (May 31, 2016) 70.5% (May 31, 2016) (FY2014)





otal	95,869,800,000yen
Ordinary accounting	50,671,600,000yen
Corporate accounting	28,593,400,000yen
pecial accounting (Excluding the amount or normal accounting)	16,604,800,000yen
ancial Affairs Situation (FY2014 Ordin	ary Accounting)

Ordii	nary Acco	unting)	
year av	erage)	0.33	
		9.0%	
		88.9%	
		7.0%	
		9.7%	
	16,280	,814,000yen	
nds	65,621	.900,000ven	

■ Lake & Port (For Tokyo/Yokohama) Lake Tazawa - Kakunodate - Omagari - Yokote Tokyo - Yokohama - Kamakura - Fujisawa